March Climate Bulletin for Fisheries

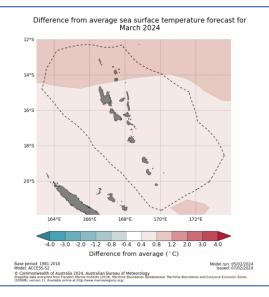
A monthly bulletin issued by the Vanuatu Meteorology & Geo-hazards Department that provides concise one-month outlook on climatic conditions over Vanuatu that the fisheries sector can use for better decision-making.



El Niño-Southern Oscillation (ENSO)

ENSO status continues to be in El Niño. El Niño events typically increase the chance of below average rainfall in Vanuatu, resulting in drier conditions and warmer daytime temperatures.

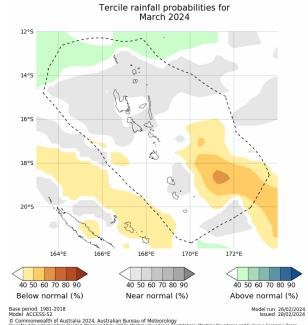
El Niño hemi stap yet. Lo taem blo wan El Niño l kat hae Janis blo Vanuatu I save kasem ol bilou nomol renfol we I save mekem ples I drae plante mo ples I hot tumas lo day.



Sea Surface Temperature Forecast

Sea surface temperature is expected to be 0.4°C warmer than usual across the country, and up to 1.2 °C warmer in Torba province.

Tempreja blong solwota bae hemi wom bitim nomol lo full Vanuatu. Tempreja blo solwota I save kasem 1.2°C lo Torba Province mo 0.4°C lo efri nara province.



Rainfall Outlook

Rainfall is likely to be near normal for all provinces this month.

Efri aelan lo Vanuatu bae oli kasem ol renfol we bambae oli klosap lo nomol.





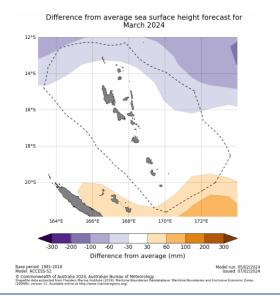








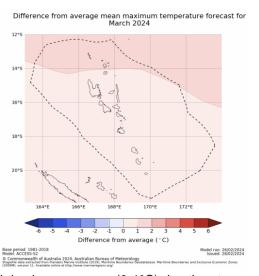


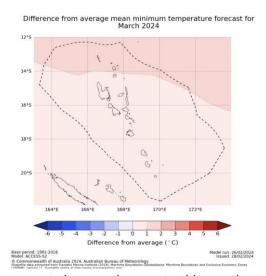


Sea Level Forecast

Most of the country is expected to have near normal sea level.

Plante lo ogeta aelans blo Vanuatu bae oli save luk solwota we klosap lo ol nomol level.





Slightly above average (0-1°C) day-time temperatures are expected across the country this month, particularly in Torba province (1-2°C).

- Tempreja blong dei bae wom lelebet bitim nomol wetem wan diffrens blong 0-1°C,be Torba Provinec hemi save kasem 1-2°C.

Slightly above average (0-1°C) night-time temperatures are expected across the country this month, particularly in Torba province (1-2°C).

- Tempreja blong naet bae wom lelebet bitim nomol wetem wan diffrens blong 0-1°C, be torba I save kasem 1-2°C difrens

Tide Outlook for March

Port Vila Harbour					
Lowest Tide	Date	Time (VUT)	Highest Tide	Date	Time (VUT)
0.20m	9 Mar	11:25pm	1.57m	12 Mar	7:06am

Luganville Harbour					
Lowest Tide	Date	Time (VUT)	Highest Tide	Date	Time (VUT)
0.09m	9 Mar	10:38pm	1.85m	10 Mar	4:47pm

Moon Phases for March

Fes Kwata	Ful Moon	Las Kwata	Niu Moon
17 March	25 March	4 March	10 March







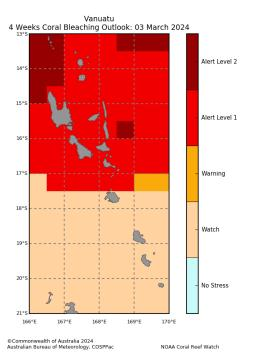








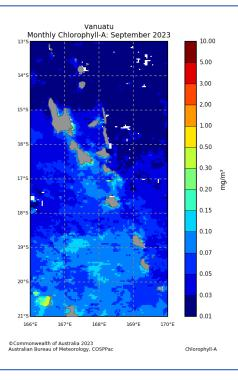




Coral Bleaching Outlook

Alert 1 is in place for Torba, Sanma, Penama, Malampa and parts of Shefa provinces. A Watch is in place for more southern islands.

Alet 1 istap long Torba, Sanma, Penama, Malampa Mo sam pat blong shefa. Warning istap long southern aelans.



Chlorophyll A status from Sep 2023

Chlorophyll concentrations from September were low especially in the northern islands. Pockets of higher concentrations were found at the southern coasts of Espiritu Santo and Malakula, reaching 0.30mg/m3.

Level blong Klorofil since Septemba hemi low long noten aelans. Klorofil I hae lelebet (0.30mg/m3) long soaten pat blong Santo aelan mo Malekula.

Bulletin Highlights for March 2024			
ENSO:	El Niño	Max Temp:	\uparrow
SST:	↑	Min Temp:	\uparrow
Rainfall:	-	Coral Bleaching:	\uparrow
Sea Level:	-	Chlorophyll:	\downarrow















		Offshore fisheries	Lagoon fisheries
EL Nino Southern Oscillation (ENSO)	El Nino La Nina		
Sea Surface Temperatures	Further South	 Higher likelihood of warmer water tuna species skipjack and yellow fin. Fish on warm side of SST fronts for natural biological hotspots. 	
Sea Level	> 200 mm < - 200 mm		
Rainfall	Above normal Below normal		
Maximum and Minimum Temperature	Above average Below average		
Coral Bleaching Level	Warning Alert 1 Alert 2		Reduce storm water and fertilizer runoff Avoid using herbicides and pesticides When anchoring boats, avoid anchoring near places with careefs Encourage offshore fishing to alleviate stressors in the left.
Chlorophyll	Above normal	Likely higher stocks for smaller pelagic fish	Higher risks of lagoon fish disease, encourage offshore fishing Limit nutrient rund monitor for algal blooms Target high chloro regions for crown of thorns starfish management activities
High and Low Tides	High Tide Low Tide		
Moon Phases	First Quarter Full moon Last Quarter		
	New Moon		

For more info, contact us:

VMGD: Free Toll (116) Telephone (+678 23866) Email (climate@meteo.gov.vu)

Fisheries Department: Telephone (+678 23119) Email (ContactFisheries@vanuatu.gov.vu)













